


# Orienteering Event Safety Plan Schoolhouse Gulch

Prescott, Arizona




Event Director		Cell:
Cell Reception	Coverage maps indicate cell phone reception is good (3-4 bars). Call 911	
Emergency Medical Service	Ambulance Police Fire Search	<b>911</b> (reception is generally good and reliable)
For Responders	Event Location - Registration Table	
	Located at the Watershed Trailhead, south of Central Prescott, approximately 4.1 miles south on the Senator Highway.	
Event Location (UTM)	367872E, 3817975N, Zone 12N	
Location (Lat/Long)	34.49493, -112.4391062 34° 29' 41.7480" N, 112° 26' 20.7823" W	
Event Location (Directions)	<ul> <li>From the Gurley and Montezuma Street Intersection in Central Prescott:</li> <li>Travel east on Gurley Street 0.4 miles to South Mount Vernon Avenue.</li> <li>Turn south on Mount Vernon Avenue (Senator Highway), then continue south for 4.1 miles to the Watershed Trailhead on the east side of the road.</li> </ul>	



# Orienteering Event Safety Plan Schoolhouse Gulch

Prescott, Arizona




Contacts		
Local Emergency Room Hospital	Dignity Health, Yavapai Regional Medical Center West Campus Emergency Room (928) 771-5100 1003 Willow Creek Road, Prescott, AZ 86301  NextCare Urgent Care (928) 443-5103 2062 Willow Creek Road, Prescott, AZ 86301	Approximately 6.1 miles  Directions: see Attachment 1
Prescott National Forest	(928) 443-8000 - non-emergency Prescott National Forest Bradshaw and Chino Valley Ranger Districts 344 S Cortez St Prescott AZ 86303	
Sheriff's Office	(928) 771-3260 - non-emergency 255 E Gurley St, Prescott, AZ 86301	
Police Department	Prescott Police Department (222 S Marina St, Prescott, AZ 86303 (928) 777-1900	
Fire Department	Prescott Fire Department Station 72 1700 W Iron Springs Rd, Prescott, AZ 86305 (928) 777-1700 - non emergency	
	Groom Creek Fire District Station 41 1110 Friendly Pines Rd, Prescott, AZ 86303 (928) 778-6519 - non-emergency	

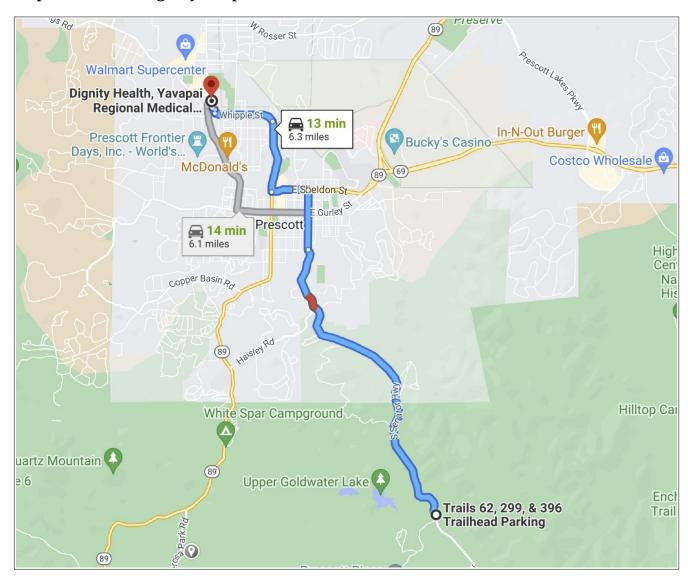


## Orienteering Event Safety Plan

Schoolhouse Gulch Prescott, Arizona




#### Attachment 1 Map to Local Emergency Hospital





### Orienteering Event Safety Plan

Schoolhouse Gulch Prescott, Arizona



### Attachment 2 Word Directions, Event Site to Local Emergency Hospital

Estimated Time: 14 min (6.1 mi)

- Head north on S Senator Hwy toward S Goldwater Lake Rd (3.7 miles)
- S Senator Hwy turns slightly right and becomes S Mt Vernon Ave (0.6 miles)
- Turn left onto E Sheldon St (0.4 miles)
- Use the right 2 lanes to turn right onto N Montezuma St (0.8 miles)
- Continue onto Whipple St (0.6 miles)
- Drive to your destination (0.1 miles)